IMPACTS FOR D7 (through next 5 days)

Winds - High

Storm Surge - High

Rainfall/Flash Flooding - High

**Tornadoes – Medium** 

Waves - High

## Hurricane Lisa BRIEFING Tue July 18, 2023 – 4pm EDT



Prepared by:

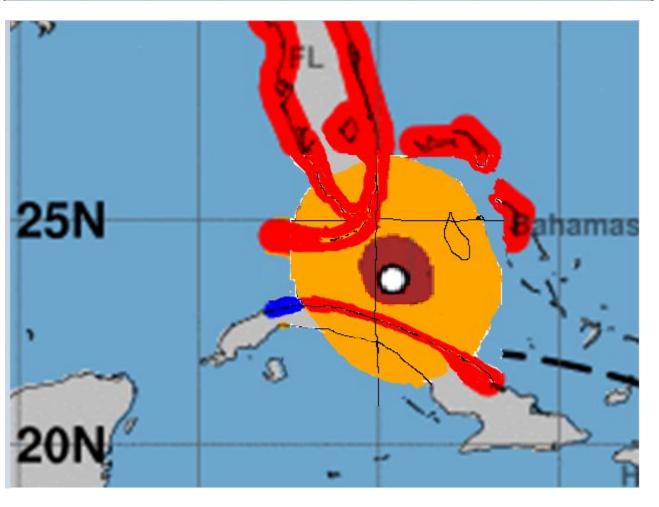
Andrew Hagen and Stephen Konarik
Tropical Analysis and Forecast Branch
NWS National Hurricane Center





Surface Wind Field of Hurricane Lisa
Sustained Winds as of 500 PM ASTTue Jul 18 2023 Advisory Number 25





# ...Tropical Storm Conditions Spreading Across South Florida and the Keys...

Summary of 500 PM EDT Information

\_\_\_\_\_

Location... 23.6N 79.7W
About 130 nm...SSE of Miami, FL
About 125 nm...ESE of Key West, FL
Maximum Sustained Winds... 75 kt
Present Movement... NW at 12 kt

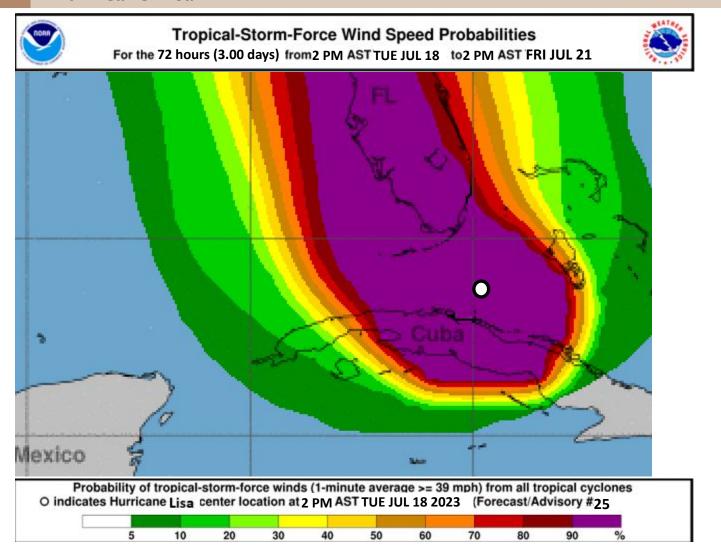
Size 34 kt...160 NE 130 SE 100 SW 150 NW Seas to 25 ft



- Hurricane Warnings and Storm Surge Warnings remain in effect for South Florida, the Florida Keys, and the west coast of Florida.
- TS winds may continue for South FL and the Florida Keys through late Wed night, with hurricane conditions arriving tonight, with the highest risk for the Upper Florida Keys
- Lisa is forecast to remain a hurricane through Wednesday night, when the center makes it closest approach to the Tampa Bay area
- Current center forecast positions through the next 5 days illustrated by dots
- White swath is potential track error through day 3
- Hatched swatch is potential track error on days 4-5

\*\* Swaths are designed so the actual track will occur inside the cone two-thirds of the time. One-third of the time, the center will track outside the cone.

**NOTE:** Do not focus on the exact track. Impacts can occur well outside the area enclosed by the cone.



· Tampa	95% (±0%)
· Key West	95% (+5%)
· Miami	95% (±0%)
Opa Locka	95% (±0%)
Ft Lauderdale	95% (±0%)

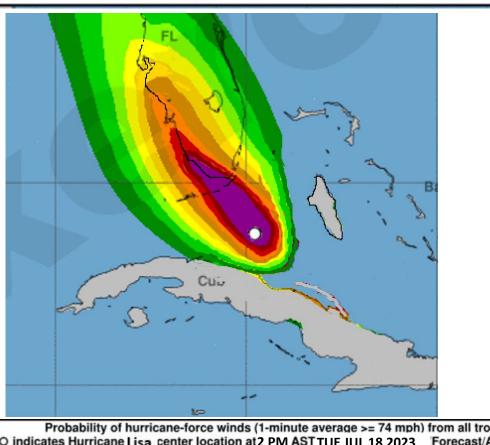
 Probabilities of sustained tropical storm force winds (34 kt to 63 kt) over the next 5 days, based off this cyclone's wind radii and track.

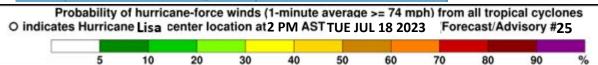


#### **Hurricane-Force Wind Speed Probabilities**

For the 72 hours 3.00 days) from 2 PM ASTTUE JUL 18 to 2 PM AST FRI JUL 21







Key West 40% (+5%)

40% (±0%) Miami

35% (±0%) Opa Locka:

30% (±0%) • Ft Lauderdale

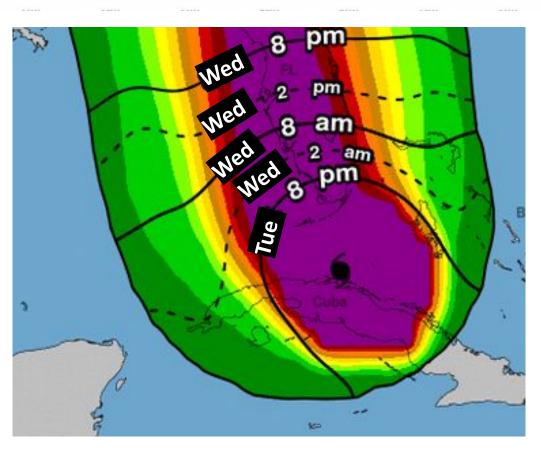
40% (+5%) Tampa

 Probabilities of sustained hurricane force winds (64 kt +) over the next 5 days, based off this cyclone's wind radii and track.




#### Most Likely Arrival Time of Tropical-Storm-Force Winds



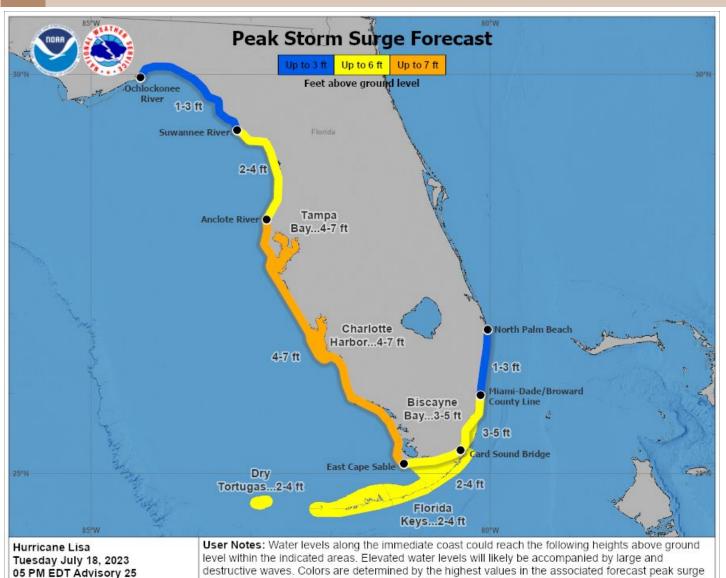




 The most likely time of arrival of Tropical Storm Force Winds (34kt to 63 kt) for this cyclone based off the current track and wind radii.

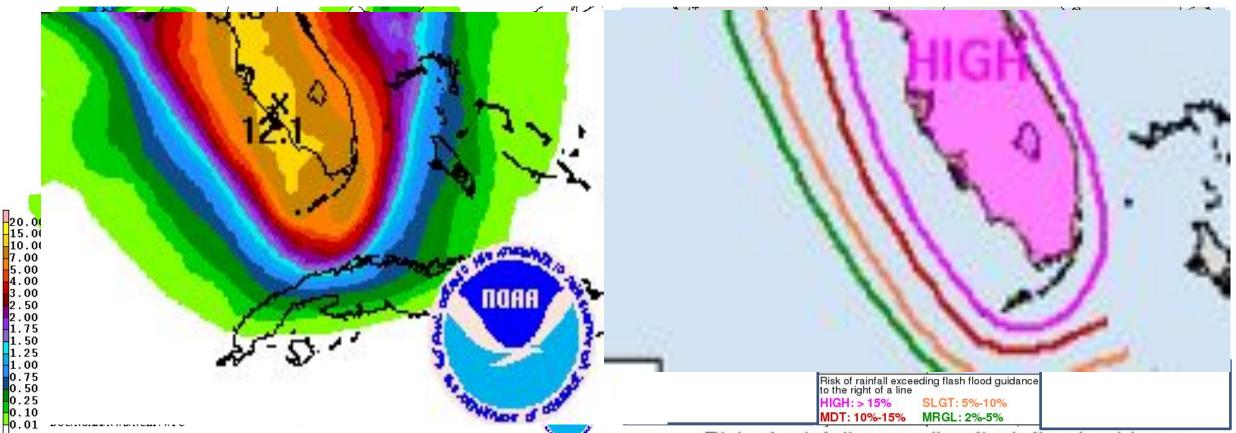


**NWS National Hurricane Center** 



- A storm surge of 4-7 ft above ground level is expected along the west coast of Florida. This includes the Tampa Bay area.
- A storm surge of 3-5 ft above ground level is forecast to occur somewhere along the coast near Biscayne Bay.
- A storm surge of 2-4 ft is forecast for portions of the Florida Keys, and for portions of the area from Anclote River to Suwannee River.

destructive waves. Colors are determined by the highest values in the associated forecast peak surge range. Values shown on this graphic are inclusive of tide.

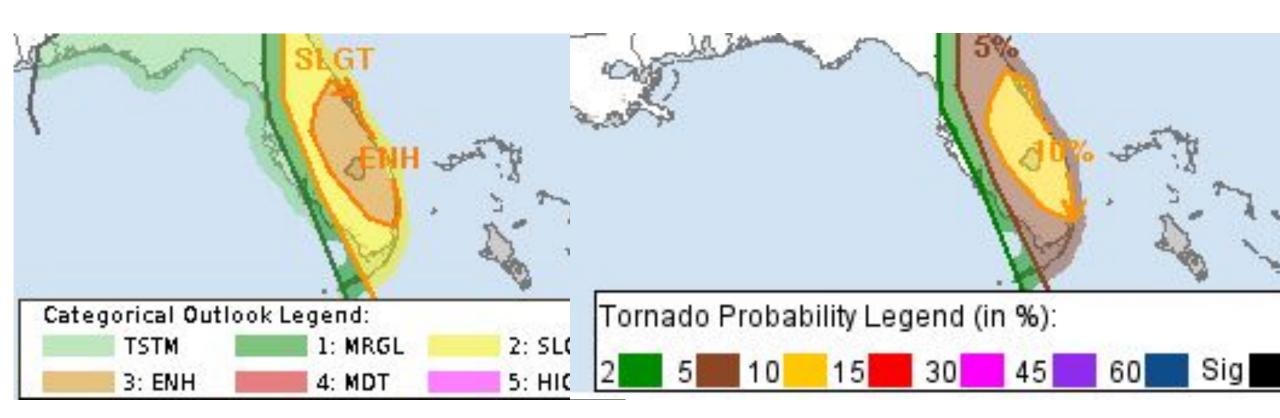


- Total rainfall in inches over the next 3 days
- Rainfall amounts 6-12" with localized amounts of 20" possible

Risk of rainfall exceeding flash flood guidance within 25 miles of a point

HIGH: > 50% SLGT: 10%-20%

MDT: 20%-50% MRGL: 5%-10%



Day 1-2 (Today through Wed night)

- Large waves and hazardous surf are already occurring along the coast of southeast Florida and the Florida Keys, and will spread northward through the evening.
- 20-25 ft seas will build this evening near South Florida and the Keys

IMPACTS FOR D7 (through next 5 days)

Winds - High

Storm Surge - High

Rainfall/Flash Flooding - High

Tornadoes - Medium

Waves - High